

#### Atlas of Living Australia An introduction

#### **Donald Hobern**

Donald.Hobern@csiro.au Brisbane, 20 May 2011

The Atlas is funded by the Australian Government under the National Collaborative Research Infrastructure Strategy and further supported by the Super Science Initiative of the Education Investment Fund



### ALA - current investment



- Australian Government funding to June 2012
  - NCRIS 2006-2011: \$8.2M
  - EIF Super Science 2009-2012: \$30.0M
  - ALA partner in-kind contributions: \$26.5M
- Mission
  - To develop an authoritative, freely accessible, distributed and federated biodiversity data management system

#### • Partners

- Representative bodies:
- Council of Heads of Australasian Herbaria
- Council of Heads of Australian Faunal Collections
- Council of Heads of Australian Entomological Collections
- Council of Heads of Australian Collections of Microorganisms
- Council of Australasian Museum Directors

- State museums:
- Australian Museum
- Museum and Art Gallery of the Northern Territory
- Museum Victoria
- Queensland Museum
- South Australian Museum
- Tasmanian Museum and Art Gallery
- Western Australian Museum

- Government:
- CSIRO lead agent
- Department of the Environment, Water, Heritage and the Arts
- Department of Agriculture, Fisheries and Forestry
- Universities:
- Southern Cross University
- University of Adelaide

# Building on the work of others







#### About the Australian Plant Census









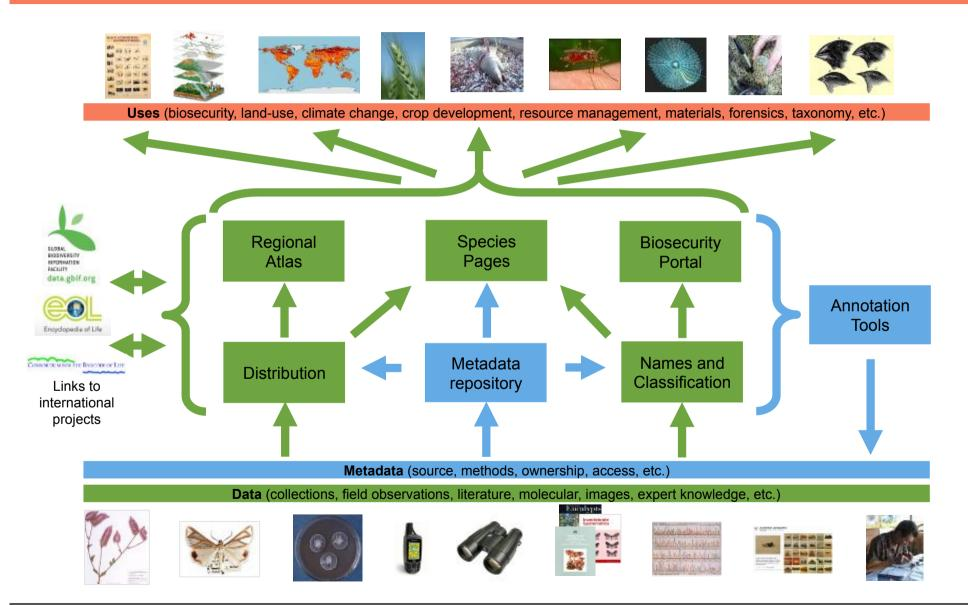


... and the Global Biodiversity Information Facility, Catalogue of Life, Encyclopedia of Life, Biodiversity Heritage Library, Barcode of Life Database, Ocean Biogeographic Information System, Morphbank, Taxonomic Databases Working Group, etc.

AD | BRI | CANB | DNA | HO | MEL | NSW | PERTH | ABRS | ASBS | HISCOM | @

# Connecting users with data

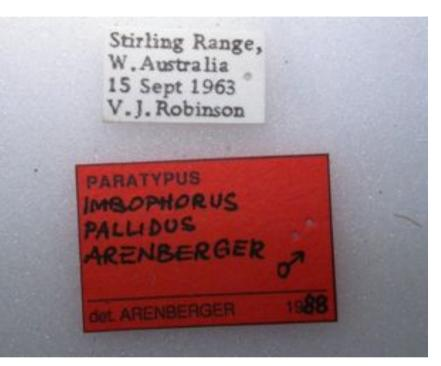




### Specimens

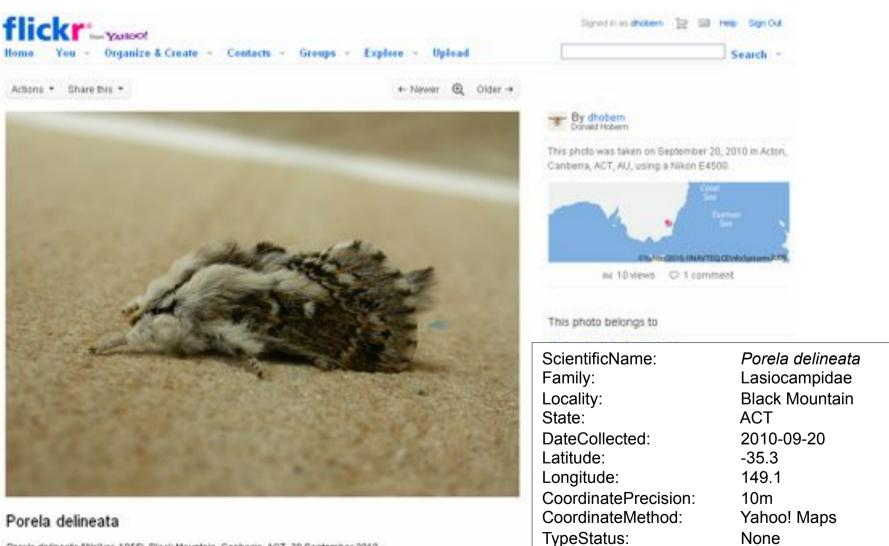






ScientificName:	Imbophorus pallidus
Family:	Pterophoridae
Locality:	Stirling Range
State:	WA
DateCollected:	1963-09-15
Latitude:	-34.3
Longitude:	118.0
CoordinatePrecision:	10000m
CoordinateMethod:	Google Earth
TypeStatus:	Paratypus

### **Field observations**

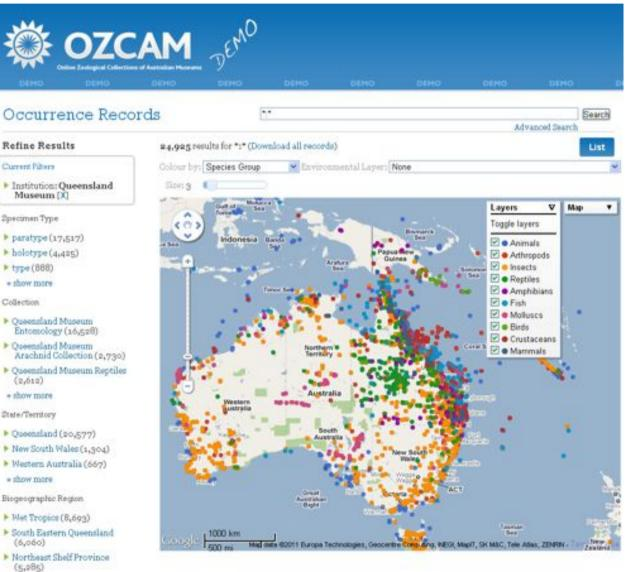


Porela delineata (Walker, 1855), Black Mountain, Canberra, ACT, 20 September 2010

# Collection data – Queensland Herbarium



# Collection data – Queensland Museum



+ show more

#### Access to data

#### Home : Explore : Occurrence Record - 180739974

#### Occurrence Record Details: 180739974

Dataset	S Arnotate Dataset
Data Provider	OZCAM (Online Zoological Collections of Australian Museums) Provider
Data Set	Western Australia Museum provider for OZCAM
Institution	Western Australian Museum. Institution Code: "WAM"
Collection	Western Australian Museum Bird Collection Collection Code: "AVIF"
Catalogue Number	172
Basis of Record	specimen Supplied as: "preservedSpecimen"
Comments	[D comments]
Faxonomy	Sa Annotate Taxonomy
Scientific Name	Gallocephalon fimbriatum
Taxon Rank	Species
Common Name	Gang-gang Cockatoo
Kingdom	Animalia
Phylum	Chordata
Class	Area
Order	Paittaciformea
amily	Cocabuidae Supplied as: "PSITTACIDAE"
Genus	Callocephaton

Logged in as Donald Hobernigicore au

ATLAS OF LIVING AUSTRALIA



#### Possible Issues

Nata validation tools identified the following possible asues:

 Miscellaneous issues: country inferred from coordinates

#### Location of record



Sharing biodiversity knowledge to shape our future

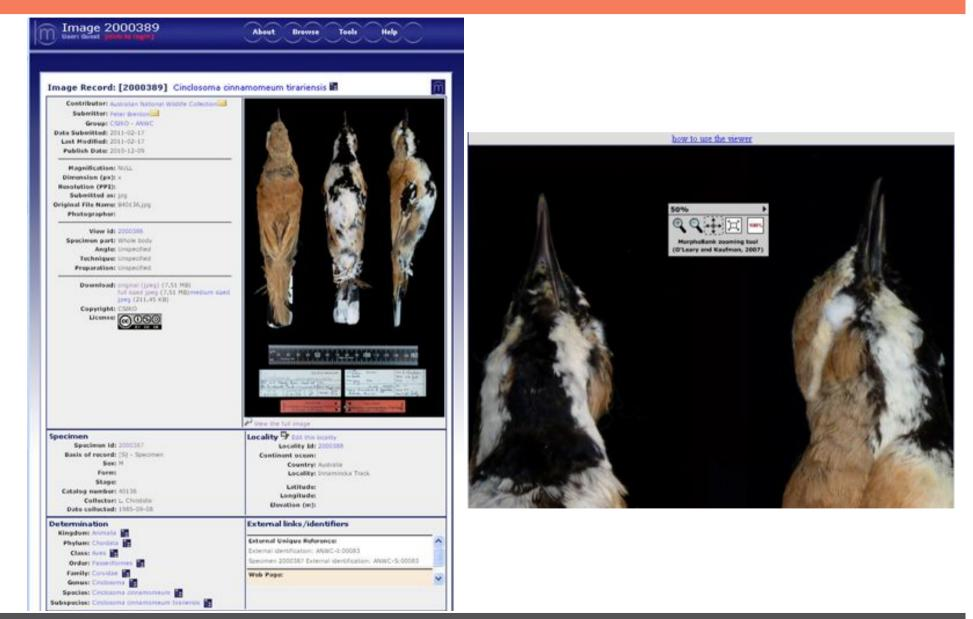
# National species lists



Australian G Department of Water, Popula	Australian Biological Resources Study Sectamentifies Australian Faunal Directory
Environmenthome	About us Contact us
Water, Popula	Sectainability, Environment, Australian Faunal Directory
	Genus Zetraschalis Mevrick. 1882 Genus Zomotiks Yano. 1961
	Genus Zrichoptiks Walsingham, 1880 Genus Wheelena Tutt, 1905
	Genus Xyrophia Meyrick, 1908




#### Images



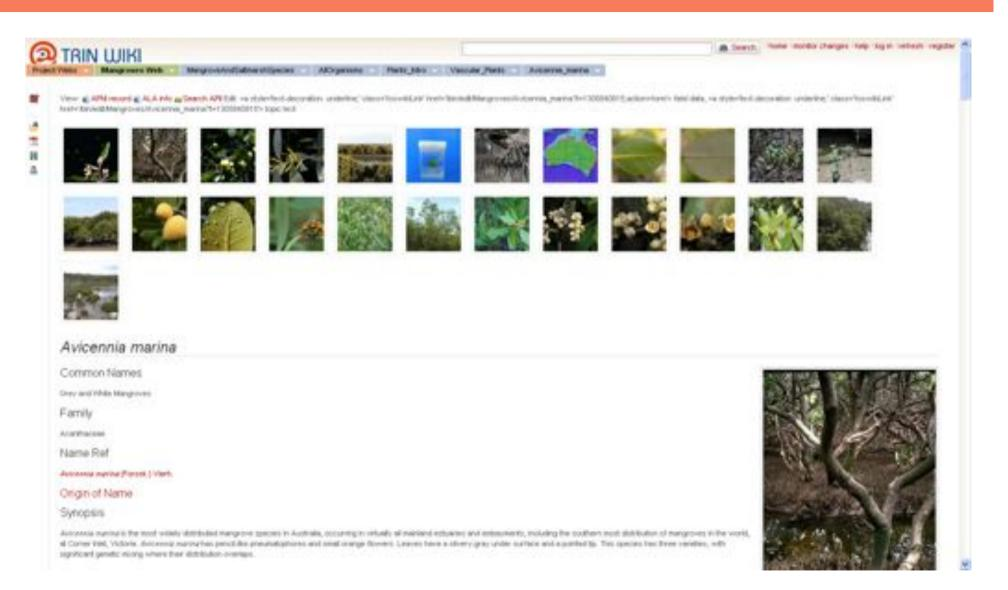
#### Literature



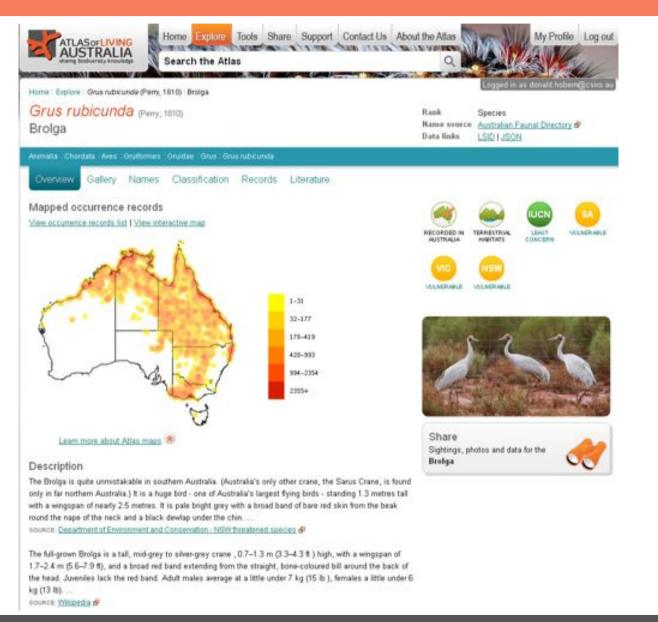


Book combinated the prostruct. Research of Distance Problem Likener

### Collaborative taxonomy



#### **Species - Brolga**

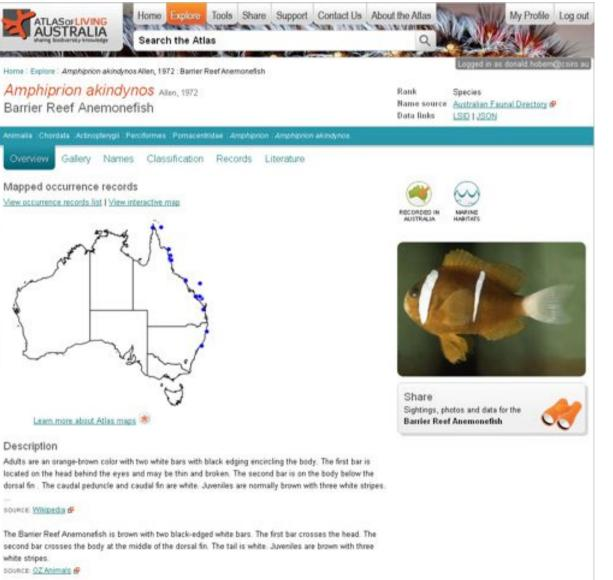


### Species – Cooktown Orchid



ATLASOFLIVING Autor Balance Support Contact Us About Search the Atlas	
Home : Explore : Dendrobium pheleenopeis Fitzg. : Cooktown Orchid Dendrobium phalaenopsis Fitzg. Cooktown Orchid	Loggod in as denald hoberng@cells au Rank Species Name searce <u>Australian Plant Names Indax #</u> Data links LSID I JSON
Presser Magnetisted Magnetispate Angeles Ontelease Developer Developer phenomenopolation     Overview   Gellery   Names   Classification   Records   Literature     Mapped occurrence records   Ist I View interactive map     View occurrence records   Ist I View interactive map	ite cooleer of the co
Online Resources	
Australian Plant Image Index 🕫 Images, Images	
🔶 Australian, Plant, Names, Index 🌮	

# Species – Barrier Reef Anemonefish



# **Spatial portal**

ATLAS OF LIVING AUSTRALIA	Search the Atlas	ols Share Support Contact Us About the Atlas My Profile Log out
Start Map Asalysis	Help	
the Layers		00
Tolyckiegos cursitulus	E 4 0 0	a mark of a mark the second se
Reptay as: O Orid ® Points		Print Inc.
Opacity:		Service and Street and Street
Rzet v i Dolowi: User defined *	1	
		N A M
Redt	( 255	
Reen:	0	
illust:	0	T And A A
Species Locations Layers riter a scientific or common name g. Macropus rubus hplead species He	•	
		B

### Local information



ATLASOFLIVING ALAST ALAST ALLAS ALLAST ALLAS

Home: Explore: Your Area

#### Explore Your Area

#### Enter your location or address

E.g. a street address, place name, postcoile or OPS coordinates (as lat, long)

Queensland museum, brisbane

Showing records for: 74 Stanley St, South Brisbane OLD 4101, Australia

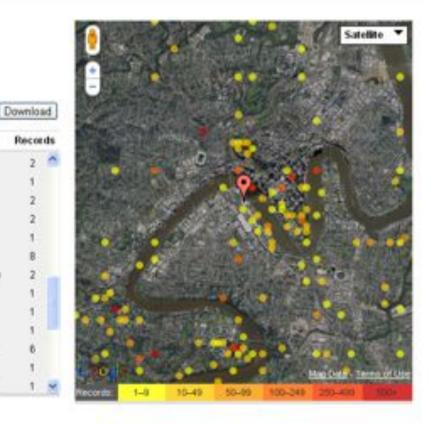
Display records in a 5 💌 km radius

Wiew all occurrence records

Search

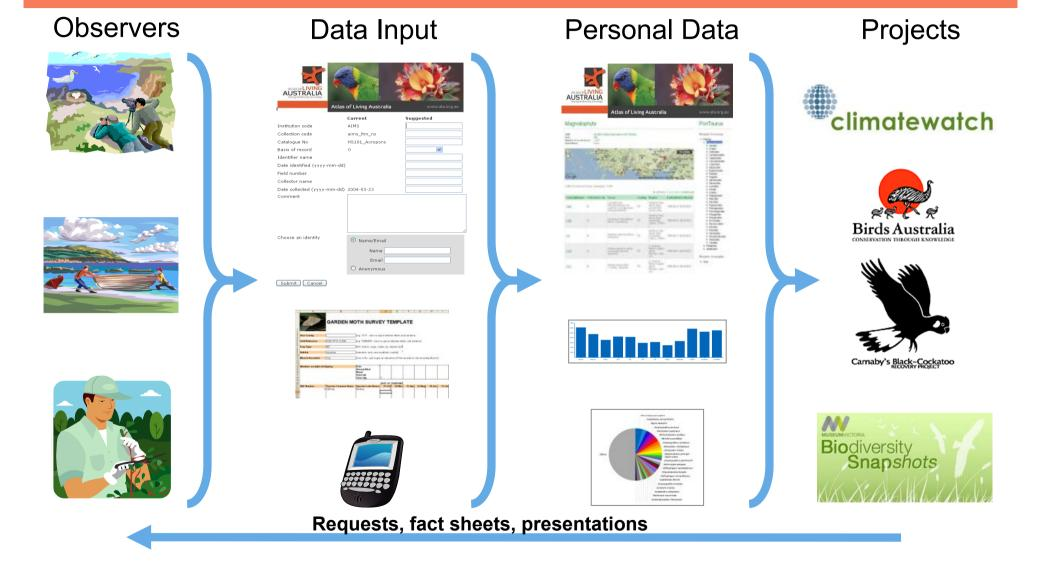
2

Group	Count	Species	Record
All Species	2947	28. Acacia podalyrifolia (Mount Morgan Wattle)	2
Animals	1551	29. Acacla spectabilis (Glory Wattle)	1
Mammals	12	30. Acacla suaveolens (Sweet Watte)	2
Bindis	219	31. Acacia ulicifolia (Prickly Moses)	2
Reptiles	-40	32. Acalypha australis	1
Amphibians	28	33. Acalypha nemorum	в
Fish	42	34. Acanthiza chrysomhoa (Yellow-rumped Thombill)	2
Insects	1110	35. Acanthiza pusille (Brown Thombill)	1
Plants	1139	36. Acanthiza regulaides (Bulf-rumped Thombill)	1
Fungi	82	37. Acanthopagrus australis (Yellowfin Bream)	1
Chromista	0	38. Acanthophia antarcticus (Common Death Adder)	6
Protozo a	1	39. Acanthopaylla payida	1
Bactoria	0	40. Acanthortynchus tenuirostris (Eastern Spinebill)	1



#### Citizen science





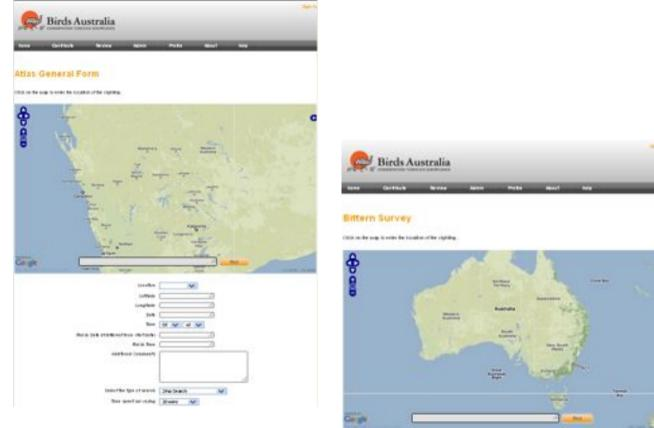
Close loop between amateur observers and research needs

#### Citizen science



me : Contribute : Contribute a l	lighting	You are logged in ac Denald Hobern@ccal
ontribute a Sighting		
Ocystola	paulinella ()	Enter the location or address of sighting
Date Date	1409/2010 E (DD/MM/YYYY)	clusies ross street Search
Time	09.00 (HH MM)	
Number obse	ved 1 w	
Location	401 Clunies Ross St, Acton ACT 2601, Australia	
Latitude	-35.27484392	105/5/65
Longitude	149.11430366	and the second
Coordinate Uncertainty	20 😁 metres	107 S/A
Observer	Donald Hobern	1. 1.9 28.8/2
Notes	(E.g. weather conditions	
	observed behaviour, etc.	and the second second
		Hint: click and drag the marker pin to fine-tune the

#### Citizen science





3	ę.,	Birds	Aust	ralia								
		Coller	-			_	-	- And	_		_	
Ca	lend:	ar sig	hting									
Tai i bees	a seator	and the	n – rheit hiller he	ands the local	terite.	microstry 1				tre -0.04	*****	***
	1.00	and the	Ophilia I	e desta								
		rtin 🗔	14									
		-	-	-147 11	-	20.0		140.00	-	-		-
10												
+												
+												
+												
1												
+												
14												
-												
-												
+												
14												
14												
14												
4												
14												
29												
19												
=												
19												
18												
14												
10												
			-					-				
10												

Conget Intellie Rear Fain Tea



### Citizen science – Wild Backyards





Sugar glider Petaurus breviceps



am.

queensland maseum

#### Identifying Characteristics

Body angle 11V even, takinegis 198 mer, weigst 130 g. Raksper body, ool pers far with black strays along middle shlawat and body. Takifikak as, or slightly thiskel than, a human-frome, usually with while to

#### Distribution/Habitat

Vedar is higher attude forects an temporal emounts. Community existing the set Agents History Produces the point of an Wourt Temporal Ambounds, Reduct Bas, Capation, Rochestale and Agents Historica Lores in point of an to 15 and made in teach of teach.



Credit: Gusterstand Montan Permission: Gusterstand Montan

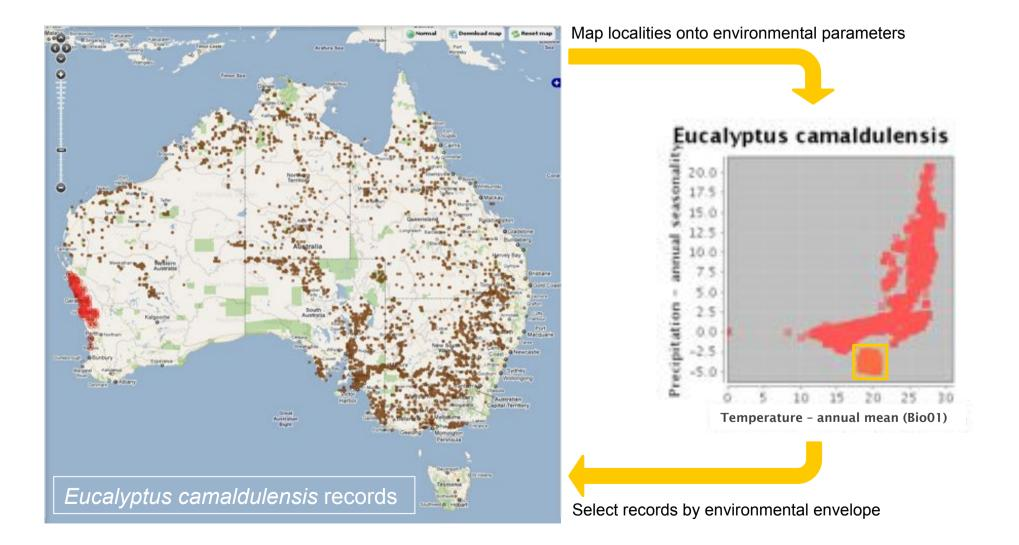
High Did

#### Taxonomy

	tieres.	Peterse Devices
	tens.	Peterse
	Family.	Pataulipe
	Deter .	Davistoria
•	CHIE	Reveals
	Platen	Chardela
	tingent.	Annuals
	(preset	Eukamsha



# Example – Environmental exploration

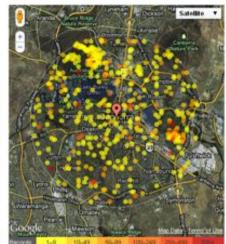


### Example – contextual identification

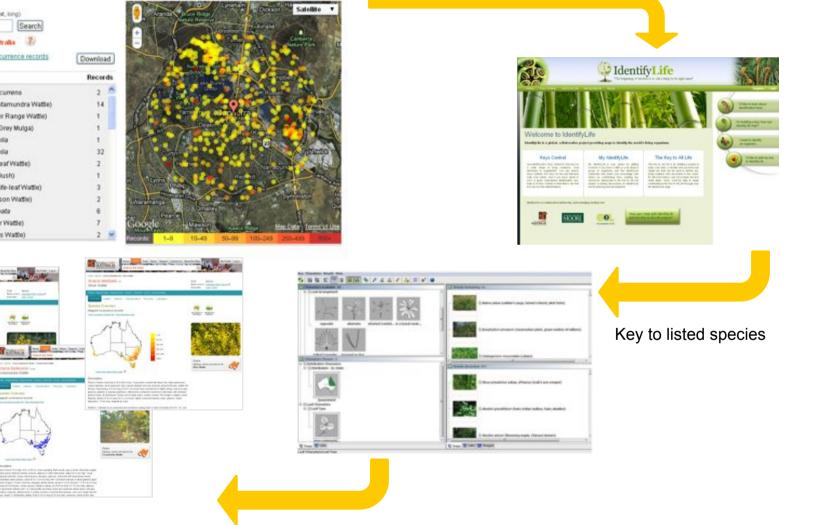
#### Explore Your Area

#### Enter your location or address

place name, p	postcod	le de GPS coordinates (as lat, long)	
		Search	
r: 1 Capital (	Ca, Ca	pital Hill ACT 2600, Australia 🛛 👔	
a 6 🛩 kr	n radiu	is Wew all occurrence records	Down
Count		Species	Rec
2811	2	Acacia balleyana x decumens	1
627	3	Acacle balleyane (Costamundra Watte)	1
23	4.	Acacia beckleri (Barrier Range Wattle)	
264	5	Acacia brachybobya (Grey Mulga)	
22	6.	Acacia buvifolia buvifolia	1
7	7	Acacia buxifolia buxifolia	1
1	8.	Acacia buxifolia (Box-leaf Wattle)	2
271	9.	Acacle covery/ (Blue Bush)	1
1535	10.	Acacia cub/formis (Knife-leaf Wattle)	3
212	11.	Acacla dawsonii (Dawson Wattle)	2
0	12	Acacia dealbata dealbata	
10	13.	Acacia dealbata (Silver Wattle)	1
0	14.	Acacia deanei (Deanes Watte)	1
	r: 1 Capital 5 v is 2011 627 23 264 22 7 1 271 1535 212 0	r 1 Cepital Cir, Ca 5 × km radiu 2011 2 627 3 23 4 264 5 22 6 7 7 1 8 1535 10 212 11 0 12 10 13	Count Species Count Species Count Accels balleyans × decuments 627 3. Accels balleyans × decuments 627 3. Accels balleyans (Contamundra Wattle) 23 4. Accels balleyans (Contamundra Wattle) 24 5. Accels balleyans (Contamundra Wattle) 25 6. Accels balleyans (Contamundra Wattle) 264 5. Accels balleyans (Contamundra Wattle) 27 6. Accels balleyans (Contamundra Wattle) 28 Accels balleyans (Contamundra Wattle) 29 A. Accels balleyans (Contamundra Wattle) 21 Accels balleyans (Contamundra Wattle) 22 Accels balleyans (Contamundra Wattle) 1535 10. Accels cutotosis (Contamundra Wattle) 212 11. Accels developed (Develop Wattle) 0 12. Accels developed (Develop Wattle)



List of Acacia species in area



Links to aggregated species information





#### The Atlas of Living Australia Participants

#### www.ala.org.au



Infrastructure Strategy